The
Local Government
Boundary Commission
for England

# North Yorkshire Council Electoral Review Parish and Community Groups Briefing



### What is an electoral review?

The
Local Government
Boundary Commission
for England

An electoral review considers the electoral arrangements for a local authority

Number of councillors







Number of divisions



Boundaries between divisions



Names of each division



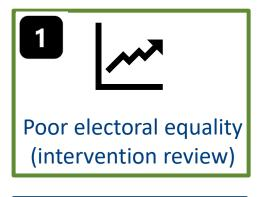
Number of councillors elected to each division





## We review authorities for one of four reasons

The Local Government Boundary Commission for England



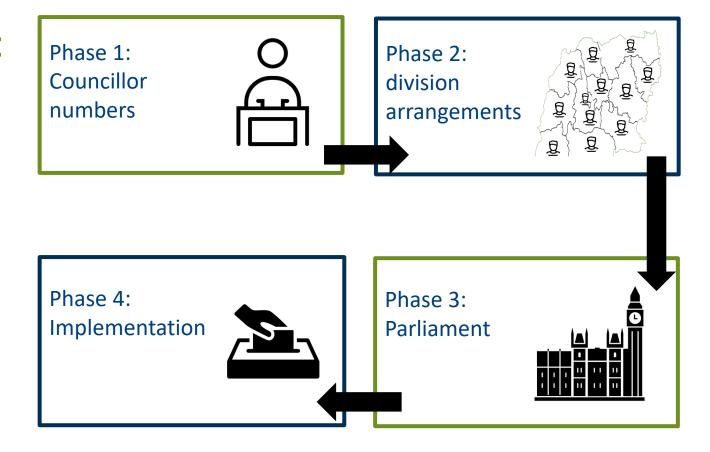






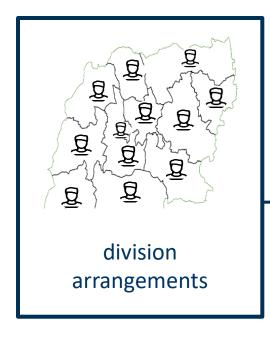
# The Local Government Boundary Commission for England

#### Process:



# Phase 2: division arrangements

The
Local Government
Boundary Commission
for England



The local community has at least two opportunities to tell us their views about how divisions should be arranged.

First consultation on division arrangements:

1 October 2024 to 9

December 2024

Consultation on draft proposals:

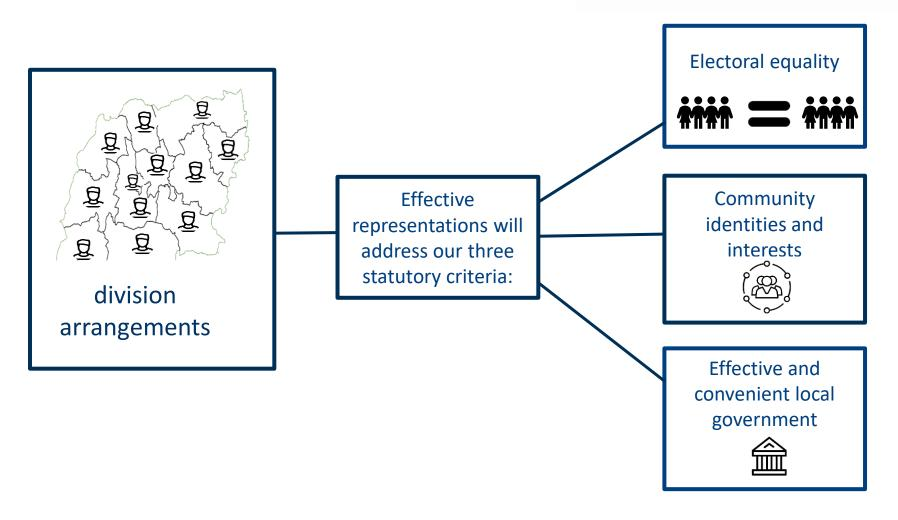
1 April 2025 to 9 June
2025

Sometimes we will hold an additional round of consultation if we want to test some proposals that are very different from our draft proposals

Publication of final proposals: 2 September 2025

# Phase 2: division arrangements (cont.)

The
Local Government
Boundary Commission
for England



# What do we mean by electoral equality?

-1 .

lectoral data

Malling Borough Counci

Jsing this sheet:

ill in the cells for each polling district. Please make sure that the names of each parish, parish ward and borough ward are correct and consistent. Check your data in the cells to the right.

#### Coroll right to see the second table That is the list here any other list is polling description you contain

use for this area?

Polling Description

Parish	Parish ward	Grouped parish	Existing ward	Electorate	Electorate
contained in a parish? If not, leave this cell blank.	a parish? If not, Knot leave this cell blank injet early		What ward is this polling district in?	ourrent electorate?	predicted electorate?
is this polling district	Is this polling district contained in a parish ward?	in a group of parishes with a		what is the	What is the

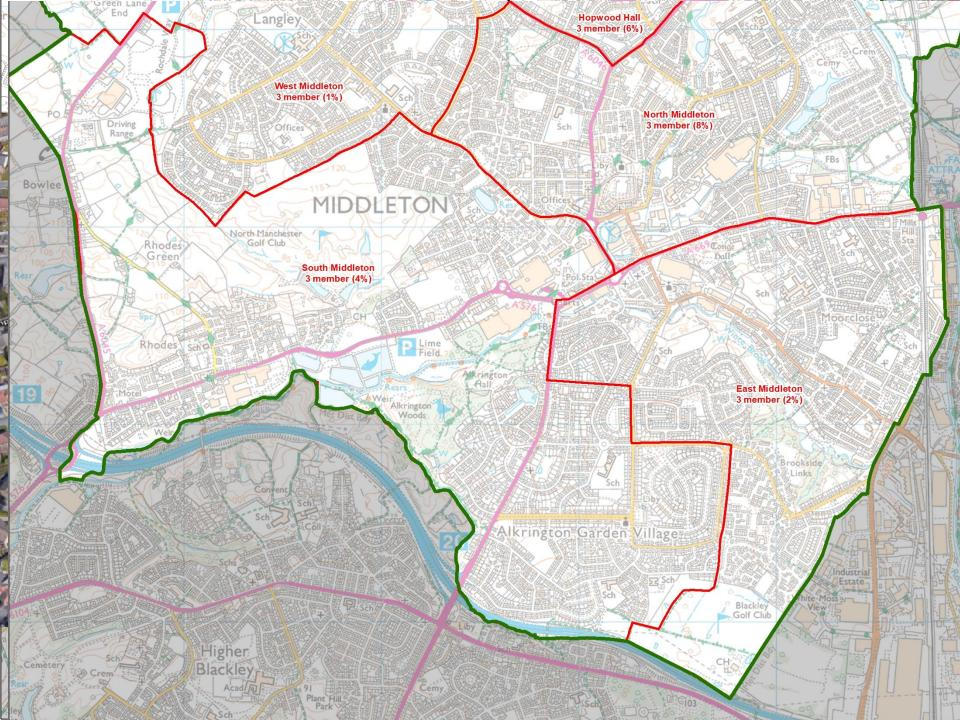
The Local Government Boundary Commission

Check your data	2021	2027
Number of councillors: Civerall electorate: Average electorate per clir:	98,327	54 106,828 1,978

Scroll left to see the first table

clirs per	Electorate 2021	Variance 2021	Electorate 2027	Varian 2027
3	5.090	-7%	5 474	-8%
	3.838	5%	4 135	5%
3	5,766	6%	6,116	3%
2	2,841	-22%	3,963	0%
2	3.612	-1%	3.833	-3%
		-4%		-5%
		6%		4%
		-2%		-3%
		6%		6%
				-1%
				-1%
				1%
				5%
				33%
				-4%
		-6%		-8%
		-2%		-4%
				-2%
				-13%
		-3%		-4%
				4%
1				-15%
3				1%
				-6%
	3 2 2 3 2 2 2 2 2 2 2 2 2 2 2 2 2 2 2 2	3 5,090 3 5,090 2 3,838 3 5,766 2 2,841 2 3,612 2 3,513 2 3,843 2 3,571 2 3,843 2 3,571 2 3,870 3 5,756 2 3,282 3 3,756 2 3,282 3 3,530 2 3,530 2 3,530 2 3,530 2 3,530 2 3,530 3 4,929 2 3,550 2 3,512 2 3,643 3 4,929 2 3,550 2 3,912 1 1,564	Clirs per   2021   2021	3   5,090   -7%   5,474   2   3,838   5%   4,135   3   5,766   6%   6,116   2   2,841   -22%   3,963   2   3,513   -4%   3,778   2   3,571   -2%   3,827   2   3,571   -2%   3,827   2   3,571   -2%   3,827   2   3,571   -2%   3,827   2   3,571   -2%   3,827   2   3,576   6%   4,197   2   3,576   3%   4,000   2   3,526   3%   4,000   2   3,528   8%   4,137   3   6,509   19%   7,916   2   3,558   2   3,558   2   3,558   2   3,578   2   3,578   2   3,578   3%   4,000   2   3,528   8%   4,137   3   6,509   19%   7,916   2   3,528   8%   4,379   2   3,568   -6%   3,632   3   5,372   -2%   5,708   3   4,929   -10%   3,934   3   4,929   -10%   3,984   3   4,929   -10%   3,984   2   2   3,530   -3%   3,802   2   3,5130   -3%   3,802   2   3,912   7%   4,125   1   1,564   -14%   1,688   3   5,632   3%   6,020

EXT	Example 1	Little Example		Little and Even Littler	Example	480	502
EX2	Example 2	Even Littler Example		Little and Even Littler	Example	67	68
EX3	Example 3	Medium Example			Example	893	897
EX4	Example 4	Big Example	Big Example East		Example	759	780
EX5	Example 5	Big Example	Big Example West		Example	803	824
CAA		Aylesford Parish	North Ward		Aylesford North & Walderslade	586	621
CAB		Aylesford Parish	Blue Bell Hill Ward		Aylesford North & Walderslade	1090	1160
CAC		Aylesford Parish	Eccles Ward		Aylesford North & Walderslade	1330	1425
CAD		Aylesford Parish	Walderslade Ward		Aylesford North & Walderslade	2084	2268
CBA		Aylesford Parish	South Ward		Aylesford South	3838	4135
ΓΑΑ		Borough Green			Borough Green & Long Mill	3158	3340
ΓAΒ		Platt			Borough Green & Long Mill	1356	1443
FAC		Plaxtol			Borough Green & Long Mill	854	919
ΓAD		Shipbourne			Borough Green & Long Mill	398	414
CCA		Burham			Burham & Wouldham	1050	1122
CCB		Wouldham			Burham & Wouldham	1791	2841
ΓBA					Cage Green	1823	1928
rbb					Cage Green	1789	1905
rca -					Castle	2048	2193
гсв					Castle	1465	1585
CDA		Ditton			Ditton	1330	1415
CDB		Ditton			Ditton	2513	2691
ΓDA		Addington			Downs & Mereworth	657	700
TDB .		Birlina			Downs & Mereworth	359	380
TDC .		Mereworth	Village Ward		Downs & Mereworth	568	622
TDD .		Offham	<u> </u>		Downs & Mereworth	614	661
TDE .		Ryarsh			Downs & Mereworth	660	700
TDF .		Trottiscliffe			Downs & Mereworth	421	449
TDG .		West Peckham			Downs & Mereworth	292	315
ΓEΑ		East Malling & Larkfiel	d East Malling Ward		East Malling	3870	4197
ΓFA		East Peckham			Hadlow & East Peckham	2547	2724
ΓFB		Hadlow	Golden Green Ward		Hadlow & East Peckham	432	475
rFC		Hadlow	Hadlow Ward		Hadlow & East Peckham	2519	2690
rga .					Higham	3653	3926
THA		Hildenborough			Hildenborough	1616	1701
гнв		Hildenborough			Hildenborough	2140	2299
T IA		. macrisciougi i			hidd	1223	1302

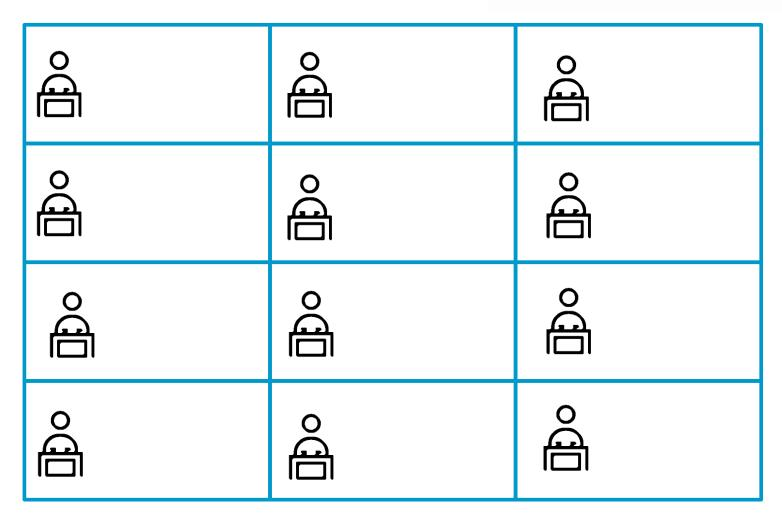


The Local Government Boundary Commission



# Number of councillors per division

The Local Government Boundary Commission for England





# The Local Government Boundary Commission for England

## What we can't consider

Political consequences

"It ain't broke, don't fix it" arguments

Parliamentary boundaries

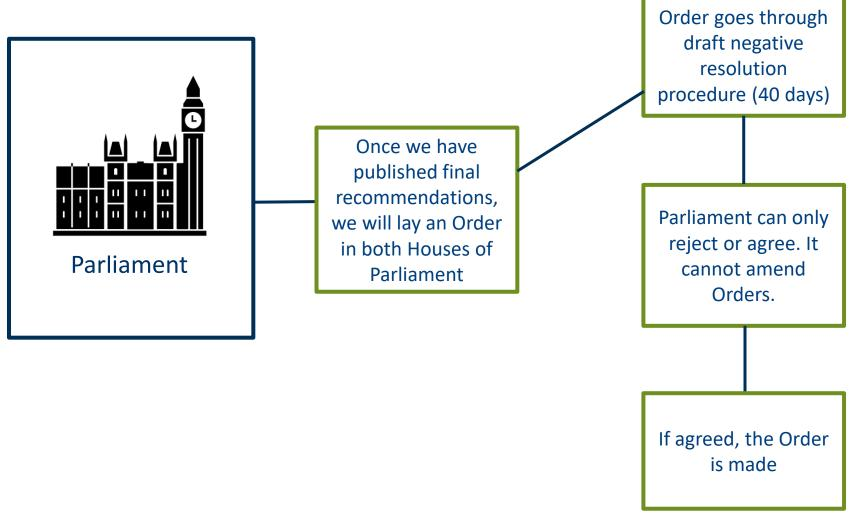
Postcodes or addresses

House prices or insurance

The external boundaries for the authority

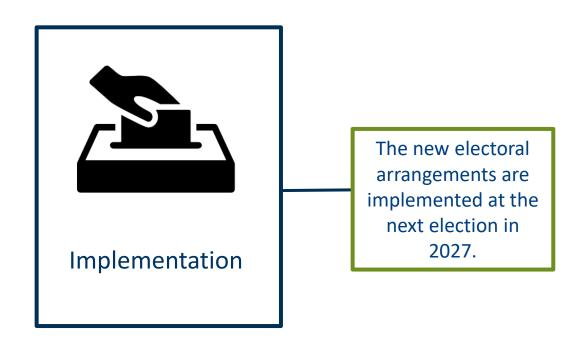
#### Phase 3: Parliament

The
Local Government
Boundary Commission
for England



#### Phase 4: Implementation

The
Local Government
Boundary Commission
for England





#### How we consult

Write to all key stakeholders in the local area













The
Local Government
Boundary Commission
for England

#### Questions?

Further questions can be directed to Jonathan.ashby@lgbce.org.uk or reviews@lgbce.org.uk